# Lakeshore News

The Official Newspaper of Otter Tail Lakes Property Owners Association

July 2022 Vol. 52, No. 4



Swimmers completing their lessons on Otter Tail Lake at Amor Park PHOTO SUBMITTED BY LANA OUREN





# OTLPOA MEMBERSHIP RENEWALS HAVE BEEN MAILED.

If you do not receive a renewal form, you are encouraged to let us know immediately. Renewal forms can be found on page 3 please fill out and mail to: PO Box 21, Battle Lake, MN 56515 or you can visit

#### www.OTLPOA.com

and under the membership section pay online.

# nside this issue

- Mission Statement 2
- President's Corner 2
- Membership Application 3
- Turn In Poachers (TIP) 4
  - Take It To The Box 4
  - Clean In Clean Out 5
  - Church Directory 6
- Attract Beautiful Songbirds 7
  - Swimming Lessons 7
- Lake Learning Clean Water 8
- Beware of Harmful Algae 8
  - Control Your Pets 9
  - Calendar of Events 10
    - Land Transfers 11
  - Maplewood State Park 12
    - Glendalough 12
    - Grilling Saftey 13
- Weather Warnings, Defined 14
- Cleaning Vinyl Boat Seats 15
  - Protect Your Oak Trees 15

Page 2

# Lakeshore News

Volume 52, No. 4 | July 2022 | Battle Lake, MN 56515

#### OTTER TAIL LAKES PROPERTY OWNERS ASSOCIATION (OTLPOA) MISSION STATEMENT

The object and purpose of this corporation shall be to promote the community welfare and civic development of all areas of Otter Tail County bordering on or approximate to the shoreline of Otter Tail Lake and such other land areas further removed therefrom as its members shall from time to time determine, and to assist the property owners within said area in the preservation of their civic areas and those of Otter Tail Lake itself, including the planting and promulgation of fish therein and the protection and preservation of wildlife on the land areas adjacent to Otter Tail Lake as may be determined by the members, to promote and develop the horticultural development of the areas described, to promote the cultural and social lives of the inhabitants of said area and to provide a vehicle by which legal or political problems common to the areas and the inhabitants thereof, including tax problems, may be resolved in any manner provided by law for the common welfare of the members of this corporation; and to that and this corporation may acquire by purchase or other means such real or personal property as may be necessary in carrying out its stated objectives and to mortgage or sell or exchange the same and to do any and all other acts permitted by the laws of the State of Minnesota in furtherance of its stated purposes.

> President | Roger Anderson • roger.anderson0515@yahoo.com • 651.301.3616 Vice President | Scott Simdorn • scottsimdorn 58@gmail.com • 701.640.1572 Secretary | secretary@otlpoa.com • Becky Kemling • beckykemling@msn.com • 218.371.9095 Treasurer | Pat Hunke • phunke@hunkestransfer.com • 218.639.4910

#### **DIRECTORS**

#### Walker Lake

Gary Overturf, garyoverturf@msn.com, 651.686.5807

#### Otter Tail Lake

Roger Anderson, roger.anderson0515@yahoo.com, 651.301.3616 Eric Gerken, egerken31@gmail.com, 320.491.1277 Pat Hunke, phunke@hunkestransfer.com, 218.639.4910 Debbie Ness, deb@yourresort.com, 218.495.2468 Scott Simdorn, scottsimdorn58@gmail.com, 701.640.1572

Linda Snyder, whip56520@yahoo.com, 701.367.9956

<u>president's corner</u>

#### Fred Rizk, frizk@aol.com, 701.635.6477 Ken Wentz, kmwmjw@gmail.com, 760.885.9668

Blanche Lake

#### Long Lake

Paul Oxberry, poxberry@outlook.com, 612.703.3116

#### Deer Lake

Mark Long, mdlongmark@outlook.com, 701.640.1033

#### Round Lake

Steve Mouritsen, steve.mouritsen@wellsfargo.com, 612.237.6927

#### Ottertail River North

Becky Kemling, beckykemling@msn.com, 218.371.9095



Hello everyone!

What a beautiful weekend on the lake for the Fourth of July celebration! The weekend blessed us with great weather, light winds and plenty of sunshine. I hope you all enjoyed your time with family and friends.

For those of you that were unable to attend our annual meeting on Saturday, June 25, here are the highlights: We introduced our newest director, Jeremy Tysdal. Jeremy and his family live on the south end of Otter Tail Lake and is a very energetic person and has a passion for keeping our lakes clean and clear. He owns and operates Tysdal Construction and will be a great addition to our Board.

Our guest speakers for the morning were Howard Fullhart, Assistant Area Fisheries Supervisor, Fish and Wildlife Division for the DNR and Jeff Moon and his associate, Jared from Otter Tail Sheriff's Department, Water Patrol. It was a very informative morning, and we thank our speakers for their time and knowledge.

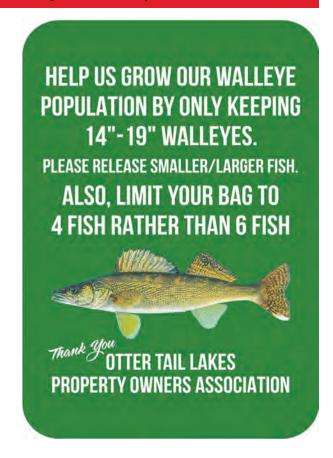
Howard spoke briefly about the fish count conducted by the DNR last fall. The DNR conducts a fish count every three years that basically projects the numbers in each class of fish based on size. Overall, fish counts appear to be very good with continued hope that fishing will continue to be enjoyable on our area lakes. He also provided information about the Otter Tail River Outlet Dam Modification Project. For more information, please contact Howard at Howard @state.mn.us.

Jeff and Jared reviewed many Minnesota water safety regulations for boating and fishing on our lakes. Please take the time to review these regulations at https://files. dnr.state.mn.us/rlp/regulations/ boatwater/boatingguide.pdf

OTLPOA Directors will be delivering this year's Lakeshore Directory over the next two weeks. Please note that your name may be listed by your last name, your first name or by your trust name if applicable.

As always, do your part to keep our lakes clean by draining, cleaning and drying your boats. spread the word about OTLPOA ask your friends to become members and get involved.

Enjoy the rest of this beautiful summer on our wonderful lakes!





Monthly Meetings now begin at 6:30pm

July 28<sup>th</sup> | Aug. 25<sup>th</sup> Sept. 22<sup>nd</sup> | Oct 27<sup>th</sup>

#### **MEMBERSHIP APPLICATION**

Otter Tail Lakes Property Owners Association Inc. | 2022 Membership (Check one)

| Property Owner Member: (Owners Lake Property)   |                                | Associat<br>(Does <u>not</u> own      |              |       |
|---|--------------------------------|---------------------------------------|--------------|-------|
| ame of Property Owner living  |                                |                                       |              |       |
| t lake property address:  |                                |                                       | <br>         |       |
| ddress of Property  |                                |                                       |              |       |
| (this is the blue house number/street for your lake home)   | City/State Zip                 |                                       | <br>         |       |
| ummer "mailing" address (5/15 – 8/30):  | House/Street #_                |                                       | <br>         |       |
| (must be valid US Postal deliverable address)   | City/State Zip                 |                                       | <br>         |       |
| Vinter mailing address (9/1-5/15):  | House/Street #_                |                                       | <br>         |       |
|   | City/State Zip                 |                                       | <br>         |       |
| Annual Dues (JanDec.)   |                                | who will let you                      |              |       |
| Annual Dues (JanDec.)  • Membership \$35.00  • Foundation \$10.00  • Worm Payment \$30.00   |                                |                                       | <b>¢</b>     |       |
| Annual Dues (JanDec.)  • Membership \$35.00  • Foundation \$10.00  • Worm Payment \$30.00 Includes \$10 donation to O   | TLPOA Fou                      | ndation                               | <br>\$       |       |
| Annual Dues (JanDec.)  • Membership \$35.00  • Foundation \$10.00  • Worm Payment \$30.00 Includes \$10 donation to 07  | TLPOA Fou<br>dation (ta        | ndation<br>x deducti                  | <br>\$\$     |       |
| Annual Dues (JanDec.)  • Membership \$35.00  • Foundation \$10.00  • Worm Payment \$30.00 Includes \$10 donation to O   | TLPOA Foundation (ta<br>1.00 ( | ndation  x deducti  Other esources to | <br>\$<br>\$ | 75.00 |
| Annual Dues (JanDec.)  • Membership \$35.00  • Foundation \$10.00  • Worm Payment \$30.00 Includes \$10 donation to 07  Additional support for the Found \$10.00 \$20.00 \$50  The OTLPOA Foundation was established to o | TLPOA Foundation (ta<br>1.00 ( | ndation  x deducti  Other esources to | <br>\$<br>\$ |       |











Submit your photos to Lakeshore News! Email RESULTS@THEMIDWEEK.COM with a brief description.





**SERVING THE LAKES AREA SINCE 1935** 

#### Turn in Poachers

Turn in Poachers (TIP) is dedicated to curbing the illegal taking of Minnesota's fish and wildlife resources. If you see or hear a violation you can Turn in Poachers (TIP) by either calling or filling out a form on the web. All reports can be made anonymously.

To report a violation, 24 hours a day, 365 days a year, call toll-free 1-800-652-9093 or key in #TIP on your cell phone. Another option is to go online and fill out a form at

www.dnr.state.mn.us/enforcement/tipreportingform.html.

#### TAKE IT TO THE BOX

Tossing or flushing old medications can pollute water and harm fish or wildlife. Otter Tail County residents have a safe, anonymous and free disposal option that minimizes risks to health and safety - Take it to the Box! Old or unused prescription and over-the-counter medications can be safely disposed of at a Take it to the Box drop box location.

These secure drop boxes are located at various law enforcement centers throughout the county. The boxes are accessible during regular business hours: 8 am -4:30 pm, M-F, unless posted otherwise.

#### Locations

Otter Tail County Sheriff's Office - 417 Court Street South - Fergus Falls Government Building - 118 N. Main Street - New York Mills Perham Police Department - 525 W. Main Street - Perham Parkers Prairie Police Department – 102 N. Otter Avenue – Parkers Prairie Ottertail Operations Center - 469 Main Street W. - Ottertail Pelican Rapids Police Department - 315 N. Broadway - Pelican Rapids Battle Lake Police Department - 108 E. Main - Battle Lake Henning Police Department - 607 2nd Street - Henning

#### Instructions

The program is 100% anonymous, no questions asked. Please follow these basic instructions:

- Leave medication in the original container
- Black out or remove your personal information from the label
- Leave the name of the medication on the container
- Drop the medication into the disposal box opening
- Absolutely no syringes, needles, or sharps accepted
- No mercury devices, household chemicals, or biohazardous waste



# CLEAN IN **CLEAN OUT**

When boating or fishing in Minnesota, protect your waters by following state aquatic invasive species laws

Remember!

#### clean

CLEAN all visible aquatic plants, zebra mussels, and other prohibited invasive species from watercraft, trailers, and water-related equipment before leaving any water access or shoreland.

#### drain

DRAIN water-related equipment (boat, ballast tanks, portable bait containers, motor) and drain bilge, livewell and baitwell by removing drain plugs before leaving a water access or shoreline property. Keep drain plugs out and water-draining devices open while transporting watercraft.

#### dispose

DISPOSE of unwanted bait, including minnows, leeches, and worms, in the trash. It is illegal to release bait into a waterbody or release aquatic animals from one waterbody to another. If you want to keep your bait, you must refill the bait container with bottled or tap water.

#### KNOW THE LAW: You may not...

- Transport watercraft without removing the drain plug.
- Arrive at lake access with drain plug in place.
- Transport aquatic plants, zebra mussels, or other prohibited species on any roadway.
- Launch a watercraft with prohibited species attached.
- Transport water from Minnesota lakes or rivers.
- Release bait into the water.

#### ADDITIONAL RECOMMENDATIONS

#### rinse

Spray, rinse, dry - Some invasive species are small and difficult to see at the access. To remove or kill them, take one or more of the following precautions before moving to another waterbody, especially after leaving zebra mussel and spiny waterflea infested waters:

- Spray with high-pressure water
- Rinse with very hot water\*
- Dry for at least 5 days

Run motor and personal watercraft for a few seconds to discharge water before leaving a water access.

Transport fish on ice — be prepared, bring a cooler.

\* These water temperatures will kill zebra mussels and some other AIS: 120°F for at least 2 minutes; or 140°F for at least 10 seconds.

#### report

Report new infestations

If you suspect a new infestation of an invasive plant or animal, take a photo and note the location, or save a specimen and report it to a local DNR invasive species contact.


https://www.dnr.state.mn.us/invasives/preventspread\_watercraft.html

# **Service Directory**











#### **ADVERTISE HERE!**

Advertise in upcoming Lakeshore News publications.

results@themidweek.com





- 2 car heated attached & 2 car detached garages
- 3 Bedroom plus den/3 bathrooms
- Amazing OT sunsets
- Close to Ottertail city and Balmoral GC.





ottertailbeth@gmail.com 320-808-6492



#### Voted the Areas Favorite Golf Course

GOLF COURSE

Located SE side of Otter Tail Lake

218-367-2055 or 218-864-5414

18 Hole Championship Golf Course

Search & Select Your Tee Time at www.golfbalmoral.com

#### Own Your Own Storage Building!



3 sizes: 32x40x12 or 36x54x14 or 32x80x14

- Reinforced concrete floors
- basic electric
- low association fees

#### Upgrades available

- insulation package
- lighted ridgecap
- garage door opener

Beth Madson, Realtor ottertailbeth@gmail.com 320-808-6492

INDIVIDUALLY OWNED & OPERATED

ALS. 225 W. Cavour

Fergus Falls, MN 56537



Highway 78/ Co. Rd. 5 near Ottertail, MN.



# TORO Call Jesse, your underground sprinkler specialist today! 218-205-1659

#### **ALLIANCE**

#### **&** Battle Lake Alliance

401 W. Gilbertson St., Battle Lake Derek Mansker, Pastor • Church—218-864-5539 Sunday Worship Service 10:00 am Fellowship & refreshments after service Find us on the web at battlelake.org

#### **BAPTIST**

#### & Basswood Baptist Church B.G.C.

38188 340th St., Richville, MN 56576 Bert Holmquist, Pastor—218-495-3800 Church—218-495-3771

Sunday School 9:30 am, refreshments following Worship Service 10:45 am Bible Study, Youth Group & Kids Club - Wednesday 7:00 pm Ladies' Bible Study - 3rd Thursday

Men's Prayer Breakfast - 1st Saturday 7:00 am Potluck Dinner - 2nd Sunday

#### First Baptist (ABC) - Battle Lake

"The Little Brown Church on the Hill" Lynn Hansen, Pastor—651-485-7378 www.firstbaptistbattlelake.org Sunday Worship 9:30 am Fellowship & refreshments 10:30 am

#### CATHOLIC

Father Leroy Schik, Pastor Office—218-864-5619 www.ollsj.org

St. James - Maine Township Saturday Mass 5:00 pm, October - April Sunday Mass 8:30am, May - September

& Saint Edward - Henning

Saturday Mass 4:00pm, May - September Sunday Mass 8:30 am - October-April

& Our Lady of the Lake - Battle Lake Sunday Mass 10:30 am

# church Directory

#### **LUTHERAN**

#### **Bethel Lutheran Church**

Battle Lake Campus: Meets at Lakes Area Community Center 112 West Main St., Battle Lake 218-862-4903

Sunday School 9:00 am (no Sunday School during summer months) Worship: 9:00am & 10:30 am Website: bethellutheran.church

#### First Lutheran - ELCA

505 W. Holdt St., Battle Lake Interim Pastor Doug Stave Visitation Pastor Tom Peterson blfirstlutheran.org Church—218-864-5686 Coffee Fellowship: 9:00 am Worship: 10:00 am Communion 1st & 3rd Sundays

#### Sverdrup Lutheran Church

PO Box 70 209 Southern Ave. E., Underwood Tammy Jacobson, Pastor Church—218-826-6919 Worship 9:00 am

#### **Tingvold Lutheran Church**

6 miles north of Underwood, Co. 1 & Co. 35 Martha Halls, Pastor Church—218-826-6487 September 1-May 31: Service 11:00 am Fellowship 10:00 am June 1-August 31: Service 10:30 am Fellowship 9:30am

#### **Zion Lutheran Church of Amor**

36051 Co. Hwy. 74, Amor Hwy. 1 and 74, 10 miles north of Battle Lake James Gronbeck, Pastor • Church - 218-495-2563 Email: office@zionamor.org Website: www.zionamor.org Summer Services May 22 - September 4 Worship 8:15 am & 10:00 am Communion 1st & 3rd Sundays

Fellowship and refreshments between services. Services are live streamed on our website and Facebook- Zion Amor. Check our website for any updates or changes to the schedule.

#### Indicates Barrier-Free Access

#### **METHODIST**

#### & Ottertail United Methodist Church

104 Shores Drive, Ottertail Rod Turnquist, Pastor Church—218-367-2270 Worship 8:45 am Coffee Fellowship following Worship

#### **Richville United Methodist Church**

130 SW 1st Ave., Richville Rod Turnquist, Pastor Church—218-346-5656 Worship 10:30 am Coffee Fellowship following Worship 2nd & 4th Sunday

#### **PRESBYTERIAN**

#### & Maine Presbyterian

30761 Co. Hwy. 45, Maine Township 2 miles north of Phelps Mill Bob Kersten, Pastor Website: mainepresbyterianchurch.org

Church—218-495-2539

Summer - Worship 9:30 am (Thru August) Coffee Following Worship Service Winter - Worship 10:00 am

# TREE TRIMMERS LLC Free Bids • Locally Owned treetrimmersllc.com Tree Removal • Climbing • Tree Pruning Custom Grooming • Storm Clean-Up Stump Grinding • Firewood For Sale Lot Clearing • Pre-Planting • Brush Mowing 55ft Boomtruck • Fully Insured Lukas Sem • 218-205-2229

#### **Heat Safety And Sun Protection**

It's July and summer is finally here. Now that the temperatures have hit 90s plus keep these tips in mind:

- Drink plenty of water regularly, even if not thirsty, and avoid drinks that contain alcohol and caffeine.
- Watch for signs of heat stroke hot, red skin; changes in consciousness; rapid, weak pulse; rapid, shallow breathing. If it's suspected someone is suffering from heat stroke, call 9-1-1.
- Do not leave children or pets unattended in vehicles.
- Wear a broad-spectrum sunscreen with a protection factor of at least 15, even on somewhat cloudy or cool days. Reapply every two hours.
- Limit exposure to direct sunlight between 10am and 4pm.
- Protect your eyes by wearing sunglasses that will absorb 100 percent of UV sunlight.

# Attract Beautiful Songbirds To Your Backyard

(StatePoint) Did you know that you can create a safe haven for wild song birds in your own backyard? By taking a few simple actions, you can provide birds with vital resources they need to thrive, as well as guard them from common flying hazards.

Protect Them

Before inviting birds to your yard and garden with food and habitat, first take measures to protect them.

Unfortunately, millions of birds die annually by striking glass, making the windows and glass doors of your home a potential safety hazard. Help reduce the risk of bird strikes by applying special decals that reflect ultraviolet sunlight from your home's windows, particularly those highly reflective of open sky. Virtually invisible to humans, they keep birds safe without affecting your view.

The ones offered by WindowAlert, for example, give the appearance of slightly frosted translucent glass, but glow like a stoplight for birds. For fuller protection, supplement the decals with WindowAlert UV Liquid, making marble-sized dots to create a "visual barrier" across glass surfaces. To learn more, visit WindowAlert.com.

You can limit other hazards to birds by ensuring cats, dogs and other predatory (but otherwise adorable) pets are monitored while outside to prevent attacks. Dogs can be trained not to attack birds. If this proves to be an issue, consider consulting a professional dog trainer on how to break this bad habit.

Feed Them

Birds in transit expend a lot of energy, but you can ease their hunt for food. Avoid the temptation to feed birds yesterday's bread. Stale breads that have developed mold could be potentially harmful to birds.

Instead, populate your garden with native flowering species and supply a bird feeder stocked with a variety of seeds. Strategic placement of a bird feeder is key in preventing bird strikes. Place your feeder either closer than three feet or farther than 30 feet from windows. Clean your feeder periodically to ensure its contents are fresh and free of potentially toxic mold.

Want to beautify your backyard naturally? By taking a few simple measures, you will give birds an incentive to visit!

| Red   | Cros         | s Swi | mming         | g L | essor      | าร   |
|-------|--------------|-------|---------------|-----|------------|------|
| ergus | <b>Falls</b> | Area  | <b>Family</b> | y Y | <b>MCA</b> | Staf |

| ions regarding location or registration,                                       |
|--|
| e call Tanya at 218-862-4603.<br>ions about specific swimming skills and       |
| ment in class, please contact Beth at 39-4489 ext. 211.                        |
| ration Fee: \$57.00<br>nool lessons are \$45.00)                               |
| GISTRATIONS AT THE BEACH.<br>E REGISTER IN ADVANCE.<br>HELD ONLY UPON PAYMENT. |
| tail Lake lessons are at Amor Park<br>Battle Lake lessons are across from      |
| Park in Battle Lake  |
|  |
| Age  |
|  |
| ell  |
| ell  |
|  |

YMCA staff and Battle Lake Public School will take every step possible to provide adequate supervision. However, as with any physical activity, there is a certain amount of risk of injury. The participating individual, parent, or guardian agrees not to hold the YMCA, Battle Lake School, employees, contractors, and volunteers responsible for claims resulting from training, attendance in, or participation in swimming lessons.

| Parent/Guardia | n Signature |         | Date   |             |
|----------------|-------------|---------|--------|-------------|
| or Office Use  | e Only      |         |        |             |
| \$             | Cash        | Check # | Online | Spreadsheet |

# STOP AQUATIC HITCHHIKERS!

Be A Good Steward. Clean. Drain. Dry. StopAquaticHitchhikers.org



www.lakesfamilyres.com

1811 E. Fir Ave., Fergus Falls • 218-739-4460

Follow us on Facebook

### Lake Learning Clean Water Indicators

Submitted by Moriya Rufer

One way to determine water quality is to do clarity monitoring (Secchi depth) and chemical testing (phosphorus) in the lake. Another way to determine water quality is to look for clean water indicators. Using both water quality monitoring and clean water indicators is a good way to fully understand your lake's health and ecosystem. In science, two explanations that come to the same conclusion are better than one.

Clean water indicators are plants and animals that live in and around the lake and rely on it for survival. Organisms reflect their environment and live there year-round (in some form). Some animals are very tolerant to pollution, while others are very intolerant. Clean water indicators are the animals that are intolerant to pollution. If your lake never had these indicators, don't worry, it could be that they never lived there. The indicators mentioned below mainly apply to lakes over 50 feet deep in northern and northcentral Minnesota. If you used to have these indicators and you don't have them any more, that's when you'll know that water quality has been impacted in some way.



#### Mavfly

Many mayflies are filter feeders found in the soft silt or sand of streams and lakes. Because mayflies can't survive in water that lacks oxygen, they are good indicators of the amount of eutrophication (phosphorus). These mayflies are everywhere during one week in June and then they're gone. They all emerge as adults at the same time to increase their chance of mating successfully.



#### Common Loon

Loons are diving birds that use their eyesight to capture their food. They need clear water and healthy fish populations. Also, in order to make nests and protect their young, they need undisturbed natural shoreline with tall vegetation. If your lake is ringed by manicured lawns, you may lose your loons due to lack of nesting areas.



#### Tullibee/Cisco

Tullibee/Cisco are important forage species for the lake's game fish. They are mainly found in lakes over 60 feet deep, and they need highly oxygenated water to live. When lakes lose their Tullibee populations.

it can indicate increased eutrophication. The loss of Tullibee then affects game fish populations because they are a major food source. To find out if your lake has Tullibee, visit the DNR Lakefinder web site: http://www.dnr.state.mn.us/lakdetrefind/index.html. Look up your lake by name and county, and when your lake information comes up, click on "Fisheries Lake Survey". This page will show the DNR Fisheries report for your lake.



#### **Freshwater Mussels**

Mussels filter oxygen and particles from the water, cleansing the water in the process and absorbing what they consume into their bodies and shells. It is for these reasons that mussels are sensitive to changes in their environment and serve as indicators of the health of our lakes and streams. Degradation of our lakes and rivers from runoff of silt and chemicals as well as physical changes from damming, channelization, and dredging, have taken their toll on native mussels in North America. In addition, invasive zebra mussels can out-compete native mussels and displace them from their native areas.

In summary, fish, birds and other aquatic organisms need a healthy habitat to survive. To maintain a healthy lake ecosystem, this habitat needs to be preserved. If these clean water indicator species disappear from your lake, it could indicate a water quality problem. Decreases in water quality and the loss of habitat and spawning sites for game species are often the primary mechanisms that create opportunities for "less popular" fish species (bullhead, carp) and aquatic invasive species. The best way to avoid this is to protect habitat where game fish spawn and rear their young. Also, to protect fish and bird food sources such as invertebrates, aquatic insects, and aquatic plants.

Enjoy the lakes! This article was written and shared by Moriya Rufer at RMB Environmental Laboratories as part of continuing education for their Lakes Monitoring Program (218-846-1465, lakes@rmbel.info). To learn more, visit www.rmbel.info.

#### **Beware of Harmful Algae Blooms**

With the intense heat of the past few days, the Minnesota Pollution Control Agency (MPCA) is asking people to be on the lookout for harmful algae blooms on lakes and rivers around the state. Be alert to the possible presence of toxic algae, which can be harmful to both people and animals. Blooms typically begin to form in hot, calm weather.

You can't tell by looking at algae if it's toxic. It may look like pea soup, green paint, or floating mats of scum, and it will sometimes have a bad smell. But harmful blooms aren't always large and dense and can sometimes cover small portions of the lake with little visible algae present. (See images of toxic algae blooms in Minnesota on the MPCA Flickr account.) Take a close look at the water and the shoreline before diving in, to try to determine if a bloom recently happened.

"If it looks and smells bad, don't take a chance. We usually tell people: If in doubt, stay out," says Pam Anderson, MPCA Water Quality Monitoring Manager. "If you're not sure, it's best for people and pets to stay out of the water." If you do come in contact with blue-green algae, wash off with fresh water immediately, paying special attention to the areas your swim suit covers. Rinse off pets with fresh water, too, and keep them out of algae that has accumulated on shore.

People can become sick from swallowing or having skin contact with water that has toxic algae, or by breathing tiny droplets of water in the air. In most people, symptoms are mild and may include vomiting, diarrhea, rash, eye irritation, cough, sore throat, and headache.

However, dogs are more likely than people to get sick or even die after contact with harmful algae blooms, in part because they are smaller. Dogs are also more willing to wade into lakes with algal scum. Dogs tend to swallow water while swimming, and lick their coats afterwards, swallowing algae on their fur. Dogs exposed to bluegreen algae can experience symptoms such as vomiting, diarrhea, rash, difficulty breathing, general weakness, liver failure, and seizures. If your dog has symptoms after visiting a lake, seek veterinary care immediately. Several dog deaths in the state have been attributed to toxic algae.

A few years ago, the Tagte family lost their dog, Copper, after he played in Prairie Lake in Sherburne County. Testing later showed toxic algae in the lake water.

Some cities, counties, or even resorts with popular beaches on lakes that are prone to harmful algae blooms may wish to test for toxic algae during the summer season. The MPCA has recently developed guidance and tools to help beach managers choose monitoring strategies and communicate with users about limiting their risk of exposure to harmful algae blooms. Learn more on the Harmful algae blooms: Water recreation advisories page.

Learn more about harmful algae blooms on the Blue green algae and harmful algae blooms page. Visit the Minnesota Department of Health's Harmful Algal Blooms page to report human or animal illnesses you suspect were caused by toxic algae.

Published on: Friday, July 10, 2020 Source: https://www.pca.state.mn.us/ featured/beware-harmful-algae-blooms

Page 9



#### Control Your Pets -

While letting your pet outside or taking your pet for a walk please be considerate of your neighbors and their families. Keep your pet contained and on a leash.

Activities such as walking, biking, jogging, etc. allow us to enjoy the outdoors but that can change quickly when out of the blue someone is attacked and bitten by someone's pet. This can result in ER or veterinarian visits.

Otter Tail County has an ordinance called the Otter Tail County Animal Health & Control Ordinance (adopted 11-1-89). The purpose of this ordinance is to protect the public from animals with a history of inflicting bodily injury upon humans and to protect the public from animals from exposure to rabies.

Quarantine: Animals identified as inflicting bodily injury to humans or other animals shall be quarantined by the County Health Department of Sheriff's Office.

Minnesota Statues

347.22 DAMAGES, OWNER LIABLE.

If a dog, without provocation,

attacks or injures any person who is

acting peaceably in any place where

the person may lawfully be, the owner

of the dog is liable in damages to the

person so attacked or injured to the full

amount of the injury sustained. The term

"owner" includes any person harboring

or keeping a dog but the owner shall be

primarily liable. The term "dog" includes

quarantine shall be for at least ten (10) days, and the animal shall be held in a holding pen at the Otter Tail County Humane Society or at the office of veterinarian, unless the Health Department Sheriff's Office determines

be immunized for rabies unless current vaccination can be documented. Bite History: Any animal inflicting bodily injury on two or more occasions or substantial bodily harm on one or more occasions is hereby declared a danger to public safety. Written notice that the animal constitutes a danger to the public safety shall be served personally or by certified mail upon the owner or person in possession of the animal. The notice shall

indicate the time and place of a hearing

owner's premises. If the animal shows any

symptoms of illness during the time of the

quarantine an examination shall be made

by a designated veterinarian and a report

filed with the County Health Department.

All animals released from quarantine shall

to determine if the animal should be euthanized or dealt with in some other way to insure the protection of the public. Enforcement of the above ordinance can include a misdemeanor, citation, equitable

> relief and expenses. Please considerate, if your pet is aggressive make sure they are completely under control at all times. That could be your child or grandchild

both male and female of the canine the animal can be that is bitten. properly held on the Docks 🚨 Lifts WWW.LAKEAREADOCKS.COM WE'RE YOUR NEIGHBORS AT THE LA 23156 CO HWY 1 | FERGUS FALLS | 218-998-5400 1200 N BROADWAY (HWY 59) | PELICAN RAPIDS | 218-863-1833 SHOREMASTER 106 MEMORY LANE (HWY 210 W) | BATTLE LAKE | 218-862-3625



Distinctive Homes. Distinctive Values









#### **JULY MEETING** FOR OTLPOA COMING UP!

#### THURSDAY, JULY 28TH, 2022 OTTERTAIL CITY COMMUNITY CENTER

Meeting at 6:30pm

#### 2022 Calendar of Events


| Jul 20-23 | West Otter Tail County Fair (Fergus Falls)     |
|-----------|--|
| Jul 21-24 | East Otter Tail County Fair (Perham)           |
| Jul 22-24 | Wenonga Days (Battle Lake)                     |
| Jul 24    | Wenonga Days 5K/10K Run & Walk (Battle Lake)   |
| Jul 24    | West Central Jr. Livestock Show (Fergus Falls) |
| Jul 28    | OTLPOA Board Meeting                           |
| Aug 4-6   | WE Fest (Detroit Lakes)                        |
| Aug 5-7   | Parkers Prairie Fall Festival and Bull Ride    |
| Aug 6     | Rail Trails 100 Bike Tour (Fergus Falls)       |
| Aug 12-13 | Silver Sage Rodeo 1st Annual PRCA              |
| Aug 12-14 | Vergas Looney Days                             |
| Aug 12    | Otter Chaos Demo Derby (Ottertail City)        |
| Aug 13    | Art & Craft Affair (Battle Lake)               |
| Aug 13    | Otter Fest (Ottertail City)                    |
| Aug 13-14 | Perham Pioneer Days                            |
| Aug 25    | OTLPOA Board Meeting                           |
| Aug 26-27 | Barnsville Potato Days Festival                |
| Sep 3     | Anna Lake Animal Sanctuary 4th Annual Festival |
|           | (Underwood)                                    |
| Sep 10    | Deep Roots Festival (Pelican Rapids)           |
| Sep 22    | OTLPOA Board Meeting                           |
| Oct 27    | OTLPOA Board Meeting                           |
|           |  |

#### **EVENTS SUBJECT TO CHANGE.**

To submit an event, please contact us at:

results@themidweek.com









These are some pictures from the east area of Blanche Lake in which an abundant amount of seaweed accumulated after the storm...no one has ever remembered having this much accumulation on seaweed on their beaches. It covered the area of around eight properties and was at least four feet deep in most areas. We had to call a harvester, who worked all day harvesting the seaweed.

SUBMITTED BY K WENTZ

THANKS FOR SUBMITTING YOUR PHOTOSI

Continue to send to results@themidweek.com -or- secretary@otlpoa.com

# LAND TRANSFERS JUNE & JULY 2022

| Township   | Lake   | Date                  | Grantor  | Grantee                      | Sale Price                | <b>Property Type</b>   |
|--|--|-----------------------|--|------------------------------|---------------------------|--|
| Amor Twp   | OTTERTAIL  | 6/6/22                | GREGORY FRY  | ERIC & WENDY PENNINGTON      | 175000                    | Seasonal Rec   |
| Everts Twp   | ROUND  | 6/7/22                | PATRICIA CAROLYN GARZA   | DEBORAH HALE & DANIEL PRINCE | 399900                    | Residential  |
| Everts Twp   | ROUND  | 7/11/22               | PAMELA PEDERSON  | TRAVIS & NICOLE HANSEN       | 270000                    | Seasonal Rec   |
| Everts Twp   | ROUND  | 7/13/22               | JAMES STIMMLER   | ROBIN JOHANSEN               | 175000                    | Seasonal Rec   |
| Otter Tail Twp   | LONG   | 6/30/22               | MISTY A & DANIEL L GUSTAFSON   | JASON & HEIDI MURRAY         | 190000                    | Seasonal Rec   |
| Otter Tail Twp   | OTTERTAIL  | 6/30/22               | MARK S ANDERSLAND  | DAVID & AMANDA BUSH          | 445000                    | Seasonal Rec   |
| Otter Tail Twp   | OTTERTAIL  | 7/11/22               | DAVID C & AMY C NATHE  | MARISA & RICHARD COLE        | 410000                    | Residential  |
| AND REAL PROPERTY AND ADDRESS OF THE PARTY AND | And in contrast of the last of | And the second second | and the state of the best of the state of th |                              | Action Assessment Control | A STATE AND ADDRESS OF THE PARTY OF THE PART |

#### Maplewood State Park



#### **PARK HIGHLIGHTS**

- Fishing
- Hiking
- Horseback Trails

#### **HORSE CAMPING:**

Campsites in the equestrian campgrounds can be reserved by phone or online. Some sites are able to accommodate additional campers (up to three) Please contact the park for approval. To reserve by phone, call 866-85PARKS

#### FIREWOOD RESTRICTIONS INFORMATION:

Minnesota has enacted legislation that restricts firewood being brought to or used on DNR lands. Complete information and lists of vendors and locations where approved firewood is available are posted on the DNR Web site.

Bird Checklist available on our website for Maplewood State Park.



- The maple forest turns brilliant shades of orange, gold, and red in the fall.
- Eight major lakes and many ponds offer water lovers places to swim, fish, boat, and simply relax.
- Lake Lida has a sandy beach and large picnic areas for visitors.
- Drive along the scenic route to observe the wildlife: the park is host to 150 bird species and 50 species of mammals.
- The extensive trail system attracts hikers, horseback riders, and cross-country skiers.
- The only entrance to the park is located off highway 108 east of Pelican Rapids.

#### Lodging

• Camper Cabins, 5 cabins. Three year-round cabins with electricity; one of these is wheelchair accessible. Also one seasonal cabin with electricity and one seasonal cabin without electricity. The accessible cabin sleeps 5; the other four cabins sleep 6. Pets not allowed. More information on camper cabins

#### **Recreation Facilities**

- Picnic Area with picnic shelter
- Picnic Shelter Open Shelter Available for rent.
- Golf Course 3 within 10 miles

- Drive-in Sites, 71 sites
- Electric Sites, 32 sites
- RV Length Limit 50' Length is measured from front of tow vehicle to rear of vehicle being towed
- Backpack Sites, 3 sites
- Horse Camp, 24 sites, 200 Maximum Capacity. For reservations, contact the state park reservation service by phone or online. Some sites are available on a first-come, first-served basis.
- · Group Camp, 1 Site Accommodates up to 30 people. Site located in a remote, semi-wooded area between Bass and Beers Lakes. Vault toilets available. Water is approximately ½ mile away. Drive-in site that will accommodate tents, small trailers, or campers.

When staff are present, the Ranger Station will be open intermittently open for window service. No official office hours currently available. Use the self-registration kiosk at the park office. Leave a message if you get our voicemail, and we'll call you back.

39721 Park Entrance Rd., Pelican Rapids, MN 56572 E-mail: maplewood.statepark@state.mn.u

218-863-8383 • www.dnr.state.mn.us/state\_parks/maplewood The park entrance is located 7 mi. east of Pelican Rapids on State Hwy 108.





**RECREATION AND MEDITATION AREA OPEN TO THE PUBLIC ENTER THROUGH CHURCH PARKING LOT** 

Play & Picnic Areas - Walking Trails - Disc Golf

New Veteran and Family Tribute - Baseball - Soccer

Basketball - Pickleball - Horseshoes - Tetherball

Amor Drone Airpost - GA GA Ball - Labyrinth

Volleyball - Prayer Garden - Community Garden

Groups over 20 please call church office for reservations: 218-495-2563

ZIONAMOR.ORG



WATER & DRINKING WATER: Off in the campground for the season until May 13, 2022. Water is available yearround at the park office.

**BATHROOM FACILITIES:** Trail center restrooms are open year-round! Modern restroom facilities in the campground are closed for season until May 13, 2022. Vault toilets in the park are open year-round. Facilities are wheelchair accessible.

**SHOWERS:** Closed for season until May 13, 2022. Showers are wheelchair accessible.

**DUMP STATION:** None.

**CAMPGROUNDS:** Cart-in campground is open year-round. Camper Cabins and Yurts are open year-round, but just weekends between November 1 and March 31. The group camp is closed until May 13, 2022. Canoe sites are closed for season until April 29, 2022.

**ELECTRIC SITES:** One RV electric site is available after October 4 by calling the park. All camper cabins have electricity. Special Notes for RV Campers: There is no RV camping in park in summer.

TRAIL NOTES: The park has 11 miles of hiking trail, 5.2 miles of surfaced bike trail and 3.2 miles of mountain bike trails. In winter, park maintains 8 miles of groomed, easy to intermediate level cross-country ski trails, Snowshoeing is allowed alongside but not on groomed

SEASON RENTALS: Bicycle, rowboat, canoe, kayak, paddleboat, and stand up paddleboard rental is open until October 25, 2021. Winter rentals (crosscountry skis and snowshoes) are not available

Nestled in the transition zone between prairie and hardwood forest, Glendalough offers a true respite from civilization. Crystal clear Annie Battle Lake is a 335-acre, non-motorized "Heritage Fishery" that provides a tranquil fishing experience second to none. Special regulations sustain a steady supply of large sunfish, crappie, and the occasional walleye for the frying pan, and large bass for the camera. Near the pristine shores of this lake are a cart-in campground and canoe-in campsites, all free from the traffic and noise of traditional drive-in camping.

Annie can also be the starting point for an exploration of the park by canoe or kayak on the connecting creeks. The restored historic Glendalough lodge on the north side of the lake details the park's history as a private retreat and game farm for the Minneapolis Tribune.

A paved bike trail loop and numerous hiking trails, including two interpretive trails, meander along five lakes, through rich woods and blooming prairies. Wildlife abounds year-round, and there are many observation decks along the trails. Trails are groomed in winter for skiing and snowshoeing. Picnicking and swimming is available on two sandy lakes.

**NATURALIST PROGRAMS & PARK TOURS:** Park shares a naturalist with Lake Carlos State Park. Call park office for more information.

**BUILDINGS & ATTRACTIONS:** Molly outdoor Picnic Shelter, historic Lodge, and Dining Hall are now available to rent and can be reserved by calling the park.

#### **PARK HIGHLIGHTS**

Cart-in Tent Camping • Wildlife Observation Heritage Fishing/Large Panfish • Hiking Sandy Swimming Beach • Equipment Rentals Canoeing on Chain of Lakes

Hours: Best time to contact the park is: Daily from 1pm - 4pm 218-864-0110 • fax: 218-864-0587 email: glendalough.statepark@state.mn.us 25287 Whitetail Lane, Battle Lake, MN 56515 www.dnr.state.mn.us/state\_parks/glendalough From the town of Battle Lake, go 1.5 miles north on State Hwy. #78 and 1.8 miles east on Otter Tail Co. Hwy #16 to the park entrance.

#### NORTHWEST MINNESOTA'S PREMIER WATERSPORT SALES AND RENTALS.

We have a great selection of kayaks, paddle boards for your fun in Lakes Country!

Kayaks • Paddle Boards Towable's • Inflatables Life Jackets • Maui Mats

Ice Cream • Shaved Ice 1919 Root Beer Floats

Open 7 days a week 10am to 10pm




27896 MN-78,

Battle Lake, MN 56515 Former location of Elmer's Texas BBQ

218-862-7900

Find us at: bigfishkayaks.com https://bigfishkayaks.com/home



Being the boss means owning the details so when someone says "engineered to perfection," they better mean it. Bobcat zero-turn mowers mean business.

- 2.000 hour bumper-to-bumper, industry-leading warranty
- Optimum mowing with accelerated airflow on the AirFX™, DuraDeck™, TufDeck™ Pro and TufDeck™ cutting systems
- Engineered to outmaneuver, outlast and outperform

STOP BY TO SEE OUR NEW BOBCAT ZERO-TURN MOWERS



Lillegard Inc. Over a Century of Service (1913- 2022)

17851 Hwy. 13 West • Wahpeton, ND www.lillegardinc.com



There's nothing like outdoor grilling. It's one of the most popular ways to cook food. But, a grill placed too close to anything that can burn is a fire hazard. They can be very hot, causing burn injuries. Follow these simple tips and you will be on the way to safe grilling.

#### **SAFETY TIPS**

- ))) Propane and charcoal BBQ grills should only be used outdoors.
- ))) The grill should be placed well away from the home, deck railings and out from under eaves and overhanging branches.
- Weep children and pets at least three feet away from the grill area.
- No Keep your grill clean by removing grease or fat buildup from the grills and in trays below the grill.
- ))) Never leave your grill unattended.
- 3)) Always make sure your gas grill lid is open before lighting it.

#### **CHARCOAL GRILLS**

- There are several ways to get the charcoal ready to use. Charcoal chimney starters allow you to start the charcoal using newspaper as a fuel.
- ))) If you use a starter fluid, use only charcoal starter fluid. Never add charcoal fluid or any other flammable liquids to the fire.
- Weep charcoal fluid out of the reach of children and away from heat sources.
- There are also electric charcoal starters, which do not use fire. Be sure to use an extension cord for outdoor use.
- When you are finished grilling, let the coals completely cool before disposing in a metal container.

#### PROPANE Grills

Check the gas tank hose for leaks before using it for the first time each year. Apply a light soap and water solution to the hose. A propane leak will release bubbles. If your grill has a gas leak, by smell or the soapy bubble test, and there is no flame, turn off both the gas tank and the grill. If the leak stops, get the grill serviced by a professional before using it again. If the leak does not stop, call the fire department. If you smell gas while cooking, immediately get away from the grill and call the fire department. Do not move the grill.

If the flame **goes out**, turn the grill and gas off and wait at least **5 minutes** before re-lighting it.

#### **FACTS**

- July is the peak month for
- grill fires.

  Roughly half of the injuries involving grills are thermal burns.



# STORAGE

# Indoor - Heated - Secure







**Boats - Pontoons - PWCs - Fish Houses - ATVs - RVs** 

## Call to Reserve: (218) 535-1263

**Protect Your Investment** 

• Paved Road and Driveways • Avoid Mold and Mildew • Stays Clean • Free Up Space

\*\* Seasonal RV Sites Also Available \*\*

• Electricity • Water • Sewer • Wi-Fi • Storage Shed • Picnic Table • Firepit

30441 Amor Park Rd., Battle Lake, MN 56515 • (218) 535-1263 • Amorparkstorage@gmail.com

# WEATHER WARNINGS, DEFINED

#### SEVERE THUNDERSTORM WATCH

A Severe Thunderstorm Watch is issued when severe thunderstorms are possible in and near the watch area. It does not mean that they will occur. It only means they are possible.

#### SEVERE THUNDERSTORMS ARE DEFINED AS FOLLOWS:

1) Winds of 58 mph or higher

AND/OR

2) Hail 1 inch in diameter or larger.

#### SEVERE THUNDERSTORM WARNING

A Severe Thunderstorm Warning is issued when severe thunderstorms are occurring or imminent in the warning area.

#### **SEVERE THUNDERSTORMS ARE DEFINED AS FOLLOWS:**

1) Winds of 58 mph or higher

AND/OR

2) Hail 1 inch in diameter or larger.

#### **TORNADO WATCH**

A Tornado Watch is issued when severe thunderstorms and tornadoes are possible in and near the watch area. It does not mean that they will occur. It only means they are possible.

https://www.weather.gov/lwx/WarningsDefined

#### **SEVERE THUNDERSTORMS ARE DEFINED AS FOLLOWS:**

1) Winds of 58 mph or higher

AND/OR

2) Hail 1 inch in diameter or larger.

#### **TORNADO WARNING**

A Tornado Warning is issued when a tornado is imminent. When a tornado warning is issued, seek safe shelter immediately.

#### **HIGH WIND WATCH**

A High Wind Watch is issued when the following conditions are possible:

1) sustained winds of 40 mph or higher for one hour or more

OR

2) wind gusts of 58 mph or higher for any duration.

#### **High Wind Warning**

A High Wind Warning is issued when the following conditions are expected:

1) sustained winds of 40 mph or higher for one hour or more

2) wind gusts of 58 mph or higher for any duration.

#### STAY SAFE AND STAY ALERT











# NEW PATIENTS WELCOME!

Timely
Appointments
&
Individualized
Care



Jacob I. Ihle D.D.S

1409 College Way, Fergus Falls, MN 218-739-3245

# Cleaning Vinyl Boat Seats

Karie Dent

There are few things more frustrating for a boat owner than mildew stains taking over your vinyl seats and comfy cushions. Not only are the black spots unattractive, but they can keep you from enjoying your time on board and even diminish the overall value of your boat. If you catch it early on, removing mold and mildew is fairly simple and can breathe new life into your boat's interior. Keep reading to check out a few of our top tips for cleaning and maintaining vinyl boat seats on your pontoon boat.

#### **Routine Cleaning**

One of the best ways to prevent mold and mildew from appearing on your vinyl seats is to keep up with a regular boat maintenance schedule. Stock your first-aid kit with alcohol wipes that you can grab for quick spot cleaning.

#### On cleaning day:

- Make a solution of 1 gallon of water and 1/4 cup of mild soap.
- Use a soft cloth or sponge to wipe the vinyl in a circular motion, avoiding pooling water in the seams.
- Rinse the seats with clean water and a clean cloth to remove excess soap.

#### **Deep Cleaning**

Deep cleaning should be addressed whenever you put your boat away for the winter, mid-season and as you bring it back out in the spring. After cleaning with a mild soap solution and clean cloth, allow seats to dry completely and apply a vinyl cleaner with a soft-bristled brush or clean cloth.

#### **Removing Deep Stains**

Alcohol wipes work well to remove mold and mildew stains from the surface of your vinyl seats.

Avoid using harsh cleaners that contain ammonia, bleach, Windex

or Simple Green. They can easily scrub off or sand down the material.

#### **Replacing Vinyl Seats**

While you may be able to remove surface stains if you catch the problem early on, in many cases, the mold and mildew may penetrate the cushions. If that is the case, you may need to invest in new cushions or seat skins.

#### Proper Care for Your Bennington Pontoon Boat

Interested in more great tips for proper care and maintenance of your Pontoon?

https://www.benningtonmarine. com/en-us/articles/tips/cleaningvinyl-boat-seats/



#### Protect Your Oak Trees

Oak wilt is a disease that kills oaks. It's spread by sap-eating beetles, attracted to wounds on oak. Don't prune oak trees from April – July, when the beetles are most active.

#### Oak wilt

Oak wilt is a deadly disease that affects all species of oaks (Quercus) found in Minnesota. It is caused by a non-native, invasive fungus (Bretziella fagacearum, formerly Ceratocystis fagacearum). The fungus invades the water-conducting vessels of oaks, eventually killing infected trees. While the oak wilt pathogen can infect all oak species, those in the red oak group (leaves with pointed lobes) die about two months after infections. Bur oaks die between one and seven years after infection, while white oaks die from one to over 20 years after infection.

Oak wilt infection spreads in two ways: above ground by sap beetles and below ground through roots that have grown together, called root grafts.

Other oak problems can easily be confused with oak wilt.

#### Location

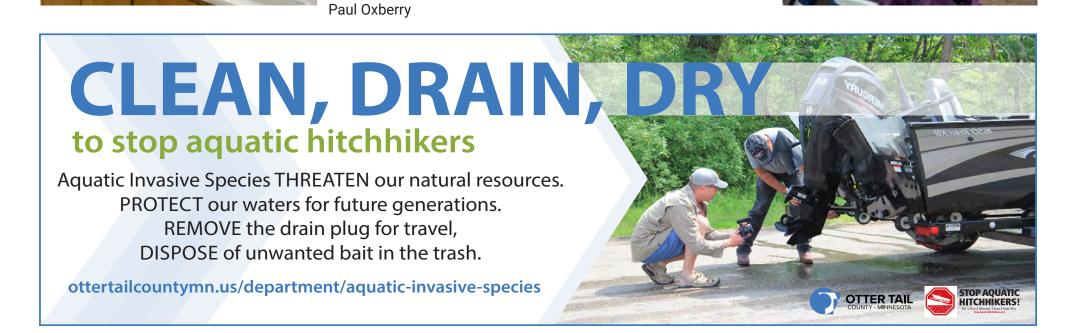
Oak wilt was first discovered in Minnesota around 1945. Today oak wilt is widespread in the southern half of Minnesota and continues to expand its range northward. To date, oak wilt covers about one-third of the area where most Minnesota oaks grow. The DNR's forest health unit wants to slow the northward progression of oak wilt, so we focus on early detection, coordinating control efforts on private lands in Morrison and Pine counties, and helping control oak wilt on public lands at the northern edge of where oak wilt is found.

If you know of oak wilt anywhere in Pine, Kanabec, the northern half of Mille Lacs County, the northern half of Morrison County, Todd County, and all areas to the north, please report with the Great Lakes Early Detection Network app (link is external) or the EDDMapS website (link is external). Take two photographs of a wilting tree to submit through the app or website: a photograph of the entire canopy and a close-up showing freshly fallen leaves or leaves on a branch. If you don't have a smart phone or the internet, report likely oak wilt to your local DNR forestry office.

https://www.dnr.state.mn.us/treecare/forest\_health/oakwilt/index.html







sitting Roger Anderson, Pat Hunke...not pictured Gary Overturf,